1

4

Distance diagram

Distances and expenditure of time of ways in the residential environment



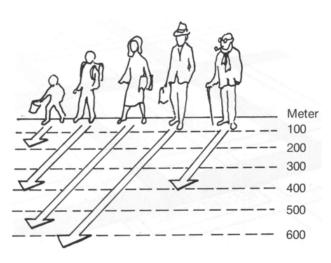
2

functional relations

The spatial radius of action of the pedestrians affected through:

The house as a starting point of the spatial and

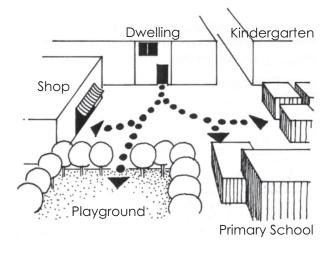
- the individual goal relations
- the reasonable way lengths and/or the
reasonable expenditure of time as a function of
of the circle of acquaintances, of the frequency
of the ways, of resistances



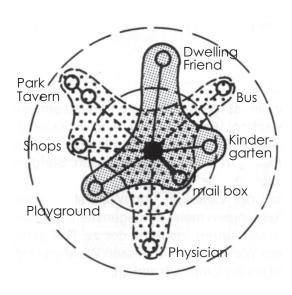
5

The spatial-functional allocation of goals

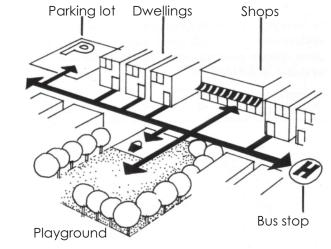
Starting point dwelling



3



6



The concatenation of goals at constant footpaths

Movement and experience ranges in the residential surroundings